

ABN: 67 070 055 319 (02) 6353 1812 0419 438 609 highground@swiftdsl.com.au

General Manager Walgett Shire Council PO Box 31 WALGETT NSW 2832

Attn: Matt Clarkson, Town Planner

Dear Matt,

Walgett Shire LEP 2013 - Heritage Schedule Recommendations regarding amendments to the schedule

Below are recommended amendments to the Walgett Shire LEP 2013 Heritage Schedule.

Removal of items

The following items have been demolished or are no longer viable and are recommended for removal from the LEP Heritage Schedule.

Locality	ltem	Address	No.	Reason
Collarenebri	Old bakery complex	18 Wilson Street	125	Partly demolished & unstable – financial hardship
Walgett	House	3 Warrena St	129	Dwelling uninhabitable – financial hardship

Inclusion of new items

The following items have been recorded since the Community Based Heritage Study was completed and are recommended for inclusion in the LEP Heritage Schedule.

1. Collarenebri Aboriginal Cemetery

Address: Gundablouie Road, Collarenebri

Property description: Lot 100 DP 1162159, Lot 63, 64, 65 DP 46643 **State Heritage Register Listing:** 01934 **Gazetted:** 19 December 2014

2. Collarenebri Racecourse Grandstand

Address: Lightning Ridge - Collarenebri Road, Collarenebri

Property Description: Lot 2 DP 1106775

State Heritage Inventory forms for both items are included as attachments to this letter.



I also recommend that a full review of the Community-Based Heritage Study be undertaken within the next five years.

I am happy to discuss any of the above recommendations.

Yours faithfully

Ray Christison

Heritage Advisor Walgett Shire

19 October 2015



		ΙΤ	EM DETAIL	S				
Name of Item	Collarene	ori Aboriginal Ce						
Other Name/s Former Name/s								
Item type (if known)	Built							
Item group (if known)	Cemeteries	and Burial Sites						
Item category (if known)	Cemetery/G	raveyard/Burial Gro	ound					
Area, Group, or Collection Name								
Street number								
Street name								
Suburb/town	Collarenebri					Pos	tcode	2833
Local Government Area/s	Walgett Shir	е				l		
Property description	Lot 100 DP	1162159, Lot 63, 64	1, 65 DP 46643					
Location - Lat/long	Latitude	S29° 32	2.635'		Longitude	E148° 37.431'		
Location - AMG (if no street address)	Zone		Easting			Northing		
Owner	Community	Group					•	
Current use	Cemetery							
Former Use	Cemetery							
Statement of significance	baby Myrum Murri commi The existence characterise developmen direct assoct Isabel is bur and in a more decoration a clustering ar of "crystalled lays out a co with their co ongoing prace demonstrate with new tec only six place process in w	nebri Aboriginal Cer Mundy in 1907. The unity of Collarenebrate and location of the detection of the Collart of new ways to ex- itations with promine ited in the cemetery nument set near the and alignment of grave of glass reinforces for the collective testament of untry. The well document of preparing glass behalongies imported the burial practices that the hologies imported es in which the use which marginalised and of mark the transition	nis site replaced if from the time the cemetery are arenebri. They are press traditional ent Aboriginal rit, and her memore cemetery entratappears to be a represents amily ties and the local Aborumented layout lass for grave duals for the mediate for the mediate for the mediate for grave duals for gra	I an e of the of	earlier burial ge establishme inders of the reflect the resiral and mourr activist and Cecognised in the The cemeter induction of the all community's the cemetery, the cemetery, the cemetery, the community's the cemetery, the community's the cemetery, the community's the cemetery, the community's the cemetery, the collars. The Collars is the collars that the collars is the collars of the collars is the collars of the collars is the collars of the colla	round that heart of an Aborestrict racial solience of the sing practices collarenebrion ame of the name of the people of the peo	ad bee riginal I egrega Murri of S. The cesident he road tes a toler with ystalled e oppoulture aginal Coepresed devel	n used by the Reserve in 1899. tion that once community and the use of memory that one another and drunities to and techniques emetery is one of intative of the loped new



	Murri community of Collarenebri which has claimed the place as its own and is actively managing it for the future. The place has state historical association, aesthetic and technical/research significance, rarity and representativeness. It also has local historical and social significance and a high degree of integrity.					
Level of Significance	State X	Local				



		DESC	RIPTION			
Designer	-					
Builder/ maker	-					
Physical Description	County of Finch. The decorated with share remembered there, deceased, family grant from the country of the coun	ne cemetery is fend ttered glass and ol Graves are arrand roupings and comi	r is situated within Portion ced and contains a large ojects relevant to the live ged on various alignment nunity connections. The aves is consistent with G	number of graves w s and interests of the ts determined by the decoration of the gra	hich are general e persons origins of the aves is highly	lly
Physical condition and Archaeological potential	The site has little a	rchaeological pote	ntial.			
Construction years	Start year	1907	Finish year		Circa	Х
Modifications and dates		1				ı
Further comments						



HISTORY

Historical notes

In her study of the Collarenebri Aboriginal Cemetery Heather Goodall noted that, prior to the occupation of the land by British settlers, traditional burial practice included placing the remains of the deceased within hollow trees and marking these trees with "elegant, concentric designs" particular to various areas. "This practice became more difficult under the surveillance of white settlers. Burial was more common, with some buried in moorillas or gravelly ridges but others buried in soft ground, in the sandhills along watercourses." In the North West burials were generally "in small clusters". The practices of burial within family groups and active tending of gravesites continued despite the invasion of Europeans and accompanying disruption of traditional culture. (Goodall 2001:3)

The establishment of an Aboriginal camp on a lagoon east of the Town of Collarenebri led to the development of a burial ground in which the local people could maintain the graves of departed loved ones. The death of an infant named Myrum Mundy in 1907 led to the development of a burial ground much closer to the camp. The racial segregation actively imposed in the Town of Collarenebri reinforced the desire of Aboriginal people to maintain their own cemetery. The separation of this cemetery from the town cemetery "allowed the community the freedom to mourn and remember their dead in their own way" (Goodall 2001:4)

The cemetery is laid out in patterns that reflect the relationships between groups of people within the Aboriginal community and reflects patterns of community and mourning. Heather Goodall noted Aboriginal community leader Isabel Flick's view of the cemetery "as a collective testament, laying out, in the most concrete way, her community's relationships with each other and with their place, the land on which Collarenebri stands, their country" (Goodall 2001:5).

Rituals of mourning practiced at Collarenebri include the elaborate process of burning and shattering glass bottles to provide covering and decoration for the graves. Bottles and jars with glass of an appropriate colour is carefully selected for each grave. These receptacles are washed and dried and a fire lit within a pit excavated for the purpose. Once the fire has burnt to hot coals the receptacles are carefully placed on the hot bed and covered with more coals and ashes. "They are left for an hour or so, then removed with a long handled shovel and then quickly plunged into cold water, so that the glass crazes with tiny internal cracks. Isabel described it as 'crystalising' and this sense of turning ordinary glass into something special, an alchemy which makes it into 'crystal' conveys the beautiful effect and intention. Only then are the bottles carefully placed between hessian bags and struck to break them into regular pieces, large or small depending on each family's preference, and packed densely onto the top of the grave. When regularly maintained and replenished, the glass forms an impenetrable cover, keeping weeds from growing on the grave and protecting it from disturbance by animals or weather. But it is not only for protection. On approaching the graves from any direction, the 'crystalled' glass catches the light, sparkling like water'. (Goodall 2001:7)

Careful tending and decoration of graves is a practice first recorded at Keera near Bingara in 1857. The use of "crystalled" glass has been noted at Euraba, Toomelah, Goondabluie, Angledool and Dungalear. Unbroken and broken bottles have also been noted on early graves at Goodooga and Burra Bee Dee. Families relocated from Angledool to Brewarrina in the 1830s introduced the use of "crystalled" glass in their own mourning practice. Goodall suggests that the use of "crystalled" glass was a progression from the earlier practice of decorating graves with carefully selected pebbles. She noted a possible progression in the use of grave adornments at Angledool and at Dungalear and suggests that the use of glass at Angledool may date from 1912 when the government station was established there. She also noted that the practice of "cooking" the glass in pits is reminiscent of traditional cooking methods. (Goodall 2001:8-9)

The practise of other traditions is also evident at Collarenebri. These include the requirement that graves be dug by hand and that the digging be done by members of the community not immediately connected with the deceased. Preferably the grave is dug in one day. Graves are also arranged in order that the deceased will "be with their mob". Families are group together and graves are decorated



thematically to identify family ties. People with incomplete or disputed connections to the Collarenebri community have traditionally been buried in the north-eastern section of the cemetery. Long before her death community leader Isabel Flick and her partner Ted Thorne determined that they would be buried "just beyond the 'strangers' place'". Isabel clearly stated that this was a deliberate gesture aimed to gather the strangers into the wider community. It was a gesture that reflects her life of activism to achieve justice for the Aboriginal community. (Goodall 2001:7)

The Aboriginal community of Collarenebri began agitating for improved access to the cemetery from the 1970s and in the early 1980s Mangankali, the Collarenebri Aboriginal Housing company refused to accept any further funding for its building program until the cemetery was provided with an all weather road. This was achieved in 1983 and the road later named Bel's Way in recognition of the huge impact of Isabel Flick on the Collarenebri community. The issue of land tenure was also raised from the late 1970s. Isabel Flick commenced negotiations with the holder of a Western Lands Lease on the property, Mrs Copeman, including the two cemetery sites and former camp site while Mangankali brokered negotiations to have Aboriginal title to the three sites recognised. In 1982 a formal recognition of Aboriginal interest in the three portions was agreed between the Western Lands Commission, Aboriginal Lands Trust and Mrs Copeman. Following extensive negotiations between the Collarenebri LALC and Mrs Copeman the three designated portions were excised from Mrs Copeman's lease and dedicated as vacant Crown Land. A land claim under the Land Rights Act was subsequently submitted for these portions. (Goodall 2001:19-20) On 27 May 1996 three portions of land within Western Lands Lease WLL5739 incorporating the Collarenebri Aboriginal burials were granted to the Collarenebri Local Aboriginal Land Council. The area was designated as Aboriginal Land Claim 3698. (Parish of Collarindabri).

	THEMES
National	Peopling the Continent
historical theme	Marking the Phases of Life
State	Aboriginal Cultures and Interactions With Other Cultures
historical theme	Birth and Death, Persons – Isabel Flick



	APPLICATION OF CRITERIA
Historical significance SHR criteria (a)	The Collarenebri Aboriginal Cemetery has been in use as a burial ground since the death and burial of baby Myrum Mundy in 1907. This site replaced an earlier burial ground that had been used by the Murri community of Collarenebri from the time of the establishment of an Aboriginal Reserve in 1899. The existence and location of the cemetery are reminders of the strict racial segregation that once characterised the Town of Collarenebri. They also reflect the resilience of the Murri community and the development of new ways to express traditional burial and mourning practices. The place has local historical significance.
Historical association significance SHR criteria (b)	The cemetery has direct associations with prominent Aboriginal rights activist and Collarenebri resident Isabel Flick. Isabel is buried in the cemetery and her memory recognised in the name of the road to the cemetery and in a monument set near the cemetery entrance. The place has state historical association significance.
Aesthetic significance SHR criteria (c)	The cemetery demonstrates a technique of grave decoration and remembrance that appears to be unique to the north-west of New South Wales. The clustering and alignment of graves represents the associations of the people buried there and the use of "crystalled" glass reinforces family ties and the memory of the departed. The cemetery is arguably the most intact of places demonstrating this practice and has state level aesthetic significance.
Social significance SHR criteria (d)	The cemetery is a place of memory for the Aboriginal community of Collarenebri. It lays out a collective testament of the local Aboriginal community's relationships with one another and with their country. It has local social significance.
Technical/Research significance SHR criteria (e)	The well documented layout of the cemetery, the use of "crystalled" glass and ongoing practice of preparing glass for grave decoration on site provide unique opportunities to demonstrate burial practices that reflect the melding of traditional Aboriginal culture and techniques with new technologies imported by European settlers. The place has state significance in this regard.
Rarity SHR criteria (f)	The Collarenebri Aboriginal Cemetery is one of only six places in which the use of "crystalled" glass has been recorded. The Collarenebri site is the most intact of these places.
Representativeness SHR criteria (g)	The cemetery is representative of the process in which marginalised Aboriginal community maintained traditions and developed new techniques to mark the transition to death and memory. It is also representative of the resilience of the Murri community of Collarenebri which has claimed the place as its own and is actively managing it for the future.
Integrity	The place has a high degree of integrity.



	HERITAGE LISTINGS
Heritage listing/s	

	INFORMATION SOURCES Include conservation and/or management plans and other heritage studies.						
Туре	Author/Client	Title	Year	Repository			
Written	Goodall, H.	Mourning, Remembrance and the Politics of Place. A study in the significance of Collarenebri Aboriginal Cemetery	2001	Collarenebri LALC			
Written	Kass, T.	Thematic History of Walgett Shire – Final Report	2003	Walgett Shire Council			
Written	LPMI	Parish of Collarindabri County of Finch Third edition		Online			

	RECOMMENDATIONS	
Recommendations		

	SOURCE OF THIS INFORMATION			
Name of study or report	Collarenebri Aboriginal Cemetery Assessment of Significance	Year of or repor	•	2013
Item number in study or report				
Author of study or report	Ray Christison			
Inspected by	Ray Christison			
NSW Heritage Manua	guidelines used?	Yes X		No 🗌
This form completed by	Ray Christison	Date	20 N 2013	ovember



IMAGES - 1 per page


Image caption	A general view over the cemetery.						
Image year	2013	Image by	Jennifer Christison	Image copyright holder	Walgett Shire Council		





IMAGES - 1 per page

Image caption	View eastwards looking over highly decorated graves.						
Image year	2013	Image by	Jennifer Christison	Image copyright holder	Walgett Shire Council		





IMAGES - 1 per page

Image caption	An older grave decorated with broken glass					
Image year	2013	Image by	Jennifer Christison	Image copyright holder	Walgett Shire Council	





IMAGES - 1 per page


Image caption	Stored glass and apparatus used in the glass shattering process.					
Image year	2013	Image by	Jennifer Christison	Image copyright holder	Walgett Shire Council	





IMAGES - 1 per page

Image caption	Monument and plaque dedicated to the memory of cultural activist and custodian Isabel Flick.						
Image year	2013	Image by	Jennifer Christison	Image copyright holder	Walgett Shire Council		





		IT	EM DETAILS				
Name of Item	Collarenet	ori Racecourse (Grandstand				
Other Name/s Former Name/s							
Item type (if known)	Built						
Item group (if known)	Recreation a	and Entertainment					
Item category (if known)	Grandstand						
Area, Group, or Collection Name							
Street number							
Street name	•	dge – Collarenebri f	Road				
Suburb/town	Collarenebri				Postcode	2833	
Local Government Area/s	Walgett Shire						
Property description	Lot 2 DP 110						
Location - Lat/long	Latitude	S29° 32		Longitude	E148° 34.725'		
Location - AMG (if no street address)	Zone		Easting		Northing		
Owner	Community	Group					
Current use	Grandstand						
Former Use	Grandstand						
Statement of significance	The Collarenebri Racecourse Grandstand was constructed in the late 1890s as part of the development of a racecourse south of the Barwon River. In 1909 or 1910 the grandstand was relocated to the racecourse reserve north of Collarenebri. The structure has associations with George Wilks who is credited with founding the original Jockey Club in Collarenebri, and with his son Joe Wilks who arranged for dismantling of the grandstand and its relocation to its current location. The grandstand is a Federation carpenter style structure which, regardless of additions to the rear the main structure retains a high degree of integrity. It has been a gathering place for district sport and entertainment since the 1890s. The grandstand has local historical, historical association, aesthetic and social significance, rarity, representativeness and a high degree of integrity.						
Level of Significance	State Local X						



		DESCI	RIPTION				
Designer	-						
Builder/ maker	-						
Physical Description	is constructed entir	The Collarenebri Racecourse grandstand is a fairly typical Federation era carpenter style structure. It is constructed entirely in milled timber with a hipped and gableted roof clad in corrugated galvanised iron. The Lysaght galvanised iron covering the roof appears to have been fitted in the 1920s.					
Physical condition and Archaeological potential	The site has little a	rchaeological poter	ntial.				
Construction years	Start year	1898	Finish year		Circa	Х	
Modifications and dates	Relocation to prese Extension of bar ar					1	
Further comments							



HISTORY

Historical notes

The town of Collarenebri developed from the 1860s around a crossing of the Barwon River located towards the northern end of the Bundinbarrina run. This rocky ford acted as a funnel and was a place at which the tracks between Maitland and Narrabri converged on their way to Walgett, the Narran and places further north. A deep waterhole was also located near the ford. Some time before 1861 William Earl established an inn named The Squatters Arms on a piece of high ground above the waterhole. He also established a store. During the early 1860s Edward Fletcher and a Mr Smith acquired a parcel of land that straddled the track from Maitland and Narrabri on the southern side of the river. Like Earl they established businesses to attract trade from those using the track. In an article appearing in the Maitland Mercury in 1866 Fletcher described the locality in December 1865 as follows: "We have two stores, a public house, with another nearly finished; the timber is also lying at Collarinbri for a Government punt; several houses and a population of about 50 people stationary." (Newman 1985:3) Collarindabri continued to develop during the 1880s with the establishment of new stores. The establishment of a Provision School was approved in June 1884 and Collarindabri Public School established in February 1885. A police station was established in the early 1880s. (Newman 1985:40)

A Permanent Common was dedicated on Crown Land located south of the Barwon River on 11 December 1895 (Parish of Pokataroo 1893). This common developed as a showground for Collarenebri and a grandstand was constructed here during the late 1890s. A separate racecourse was dedicated beside the Angledool Road north of Collarenebri on 19 October 1894 (Collarenebri Charting Map) and a Jockey Club existed in Collarenebri as early as 1888. In that year publican George Wilks was President of the club. A report in the Sydney Morning Herald on 22 May 1906 indicated that the Collarenebri Amateur Turf Club had disbanded. The club's funds, comprising £30, had been "divided between the hospital and the racecourse". (Sydney Morning Herald 22 May 1906) It appears that this was re-organised in 1909. Not long after this Joe Wilks and three others pulled the grandstand apart and re-erected it at the Collarenebri Racecourse.

An intense thunderstorm struck Collarenebri on 6 January 1912. Numerous buildings were damaged and, according to reports in the Sydney Morning Herald, the racecourse grandstand was blown away. (Sydney Morning Herald 8.1.1912) The grandstand was repaired and has been in continuous use since that time.

THEMES				
National	Developing Settlements, Towns and Cities			
historical theme	Marking the Phases of Life			
State	Towns, Suburbs & Villages			
historical theme	Recreation and Entertainment/Sports			



	APPLICATION OF CRITERIA
Historical significance SHR criteria (a)	The Collarenebri Racecourse Grandstand was constructed in the late 1890s as part of the development of a racecourse south of the Barwon River. In 1909 or 1910 the grandstand was relocated to the racecourse reserve north of Collarenebri. The grandstand has served the racing community of Collarenebri for well over 100 years and has local historical significance.
Historical association significance SHR criteria (b)	The grandstand has associations with George Wilks who is credited with founding the original Jockey Club in Collarenebri, and with his son Joe Wilks who arranged for dismantling of the grandstand and its relocation to its current location. It has local historical association significance.
Aesthetic significance SHR criteria (c)	The Collarenebri Racecourse Grandstand is a Federation carpenter style structure. Regardless of additions to the rear the main structure retains a high degree of integrity. It has local aesthetic significance.
Social significance SHR criteria (d)	The Collarenebri Racecourse Grandstand has been a gathering place for district sport and entertainment since the 1890s. It continues in this role and has local social significance.
Technical/Research significance SHR criteria (e)	-
Rarity SHR criteria (f)	Carpenter style grandstands are becoming increasingly rare in New South Wales. The Collarenebri Racecourse Grandstand has local significance in relation to rarity.
Representativeness SHR criteria (g)	The grandstand is representative of the development of the Collarenebri district in the late 19 th century. It is also representative of country racecourse facilities developed in this era.
Integrity	The grandstand has a high degree of integrity.



	HERITAGE LISTINGS
Heritage listing/s	

	INFORMATION SOURCES Include conservation and/or management plans and other heritage studies.						
Туре	Author/Client	Title	Year	Repository			
Written	Newman, C.	Collarindabri 1861-1886. The Years of Struggle.	1985				
Written		Sydney Morning Herald – various editions					
Written	LPMI	Parish of Pokataroo					
Written	LPMI	Town of Collarenebri, Western Division					

RECOMMENDATIONS					
Recommendations	The structure should be managed as part of the Collarenebri Racecourse. Current maintenance strategies should be continued.				

	SOURCE OF THIS INFORMATION			
Name of study or report		Year of or report		у
Item number in study or report				
Author of study or report	Ray Christison			
Inspected by	Ray Christison			
NSW Heritage Manual	guidelines used?	Yes X		No 🗌
This form completed by	Ray Christison	Date	29 S 201	September 13



IMAGES - 1 per page

Image caption	The northern side of the grandstand.					
Image year	2012	Image by	Ray Christison	Image copyright holder	Young Shire Council	





IMAGES - 1 per page


Image caption	The building viewed from the northeast.					
Image year	2012	Image by	Ray Christison	Image copyright holder	Young Shire Council	





IMAGES - 1 per page

Image caption	The building viewed from the northwest					
Image year	2012	Image by	Ray Christison	Image copyright holder	Young Shire Council	





IMAGES - 1 per page

Image caption	The southern side of the building.					
Image year	2012	Image by	Ray Christison	Image copyright holder	Young Shire Council	

